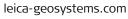
Leica DD SMART utility locator solution

Work safer, work smarter, work simpler

















Leica DD SMART utility locator solution

The Leica DD SMART utility locators and DX Shield software open the door to a connected world, anywhere, anytime. Leica DD SMART utility locators detect underground assets deeper, faster and more accurately. Understand site activity and utility locator use in greater detail with DX Shield software. The DD230/220 SMART locators are scalable and designed with the latest Bluetooth technology, providing a wire-free connection to mobile devices.

Leica DD220 SMART



Easy to use and learn with on board video support. Intuitive hardware and software significantly reduce errors.







Greater confidence with SMART locating

Connect and download data stored in the DD SMART utility locators' internal memory, including GPS positioning and transfer it back to the DX Shield software for analysis. USB connectivity provides a convenient connection to DX Office Shield for product configuration, maintenance and data analysis.

Leica DD230 SMART



DD SMART utility locators offer an easy-to-use tracing system which delivers high accuracy results without complication.





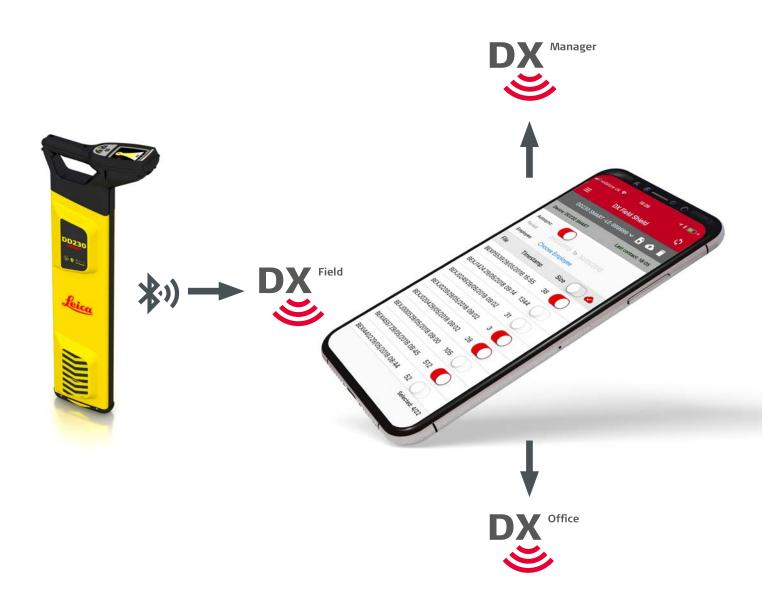
Trace utilities with confidence in environments with high utility density and complexity.



Leica DD SMART utility locator solutionSystem overview

For professionals looking to streamline utility locating operations, the Leica DD SMART utility locators create a single source solution. DX Shield software provides a space for utility analysis and a convenient connection between SMART locators to increase productivity and save time.

DX Shield software allows you to gain a better understanding of task performance and site complexities with easy-to-use reports that provide a fast and convenient overview of product use, reducing utility strikes and saving direct repair costs and project downtime.



DX Shield software

Connect your DD SMART locator with the DX Field Shield app to enable automatic data synchronisation and access your collected data using your mobile device. The DX Field Shield app provides operators with a remote transfer tool, linking data from the site to DX Manager Shield or DX Office Shield. DX Manager Shield provides organisations with a centralised hosted platform for multiple users, across multiple sites. The site notes and photos from DX Field Shield document site activities. DX Office Shield provides organisations with a scalable local solution on a single-source platform.

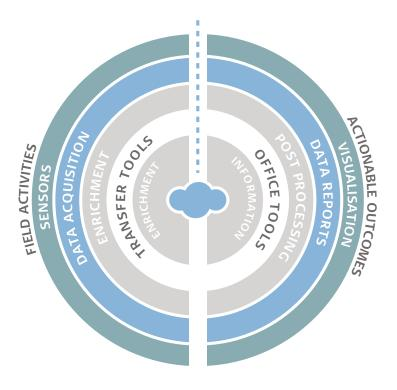


Hosted service to centralise data



FIELD APP

 Transfer locator data and site notes from the field through a mobile device





- PC software to generate reports on usage
- Connect to
 CalMaster and link to
 the web for calibration
 verification

DD SMART Locators

Technical Specifications





Power \$0 / 60 Hz mains electrical and harmonics \$15 kHz to 60 kHz \$15 kHz \$15 kHz \$131,072 (131) kHz \$131,072 (131) kHz \$131,072 (131) kHz \$132,768 (33) kHz \$12,768 (33) kHz \$12,768 (33) kHz \$12,12 kz \$12 kz \$			
Mains electrical and harmonics mains electrical and harmonics	MODE	DD220 SMART	DD230 SMART
Auto Power, Radio, 33kHz Power, Radio, 33kHz Transmitter Modes 131.072 (131) kHz 32.768 (33) kHz 8.192 (8) kHz 512 Hz 640 Hz 131.072 (131) kHz 32.768 (33) kHz 8.192 (8) kHz 512 Hz 640 Hz Depth Range Line 0.1m to 5m Line 4 inches to 16.4 feet 50nde 0.1m to 7m 50nde 4 inches to 23 feet 50nde 0.1m to 7m 50nde 4 inches to 23 feet 50nde 0.1m to 10m 50nde 4 inches to 32.8 feet Depth Accuracy* 5% 5% Bluetooth Class 2 BLE dual mode module Bluetooth Classic 2.1 Bluetooth Classic 2.1 Bluetooth 4.0 (LE) Bluetooth Classic 2.1 Bluetooth 4.0 (LE) GPS** Chipset (1): u-blox®GPS Receiver Type: GPS L1C/A, SBAS L1C/A, CZSS L1C/A, GLONASS L10.F, BeiDou B1 Accuracy (2): Horizontal Position 2.5 m Autonomous, 2.0 m SBAS, CEP Start time: Cold 45 s typical, Alded 7 s typical, Hot 1 s typical Accuracy (2): Horizontal Position 2.5 m Autonomous, 2.0 m SBAS, CEP Start time: Cold 45 s typical, Hot 1 s typical SG B internal memory Environmental Standard IP66 IP66 IP66 Operating Temperature -20 °C to +50 °C -4 °F to +122°F -20 °C to +50 °C -4 °F to +122°F Battery 7.4V Rechargeable Li - Ion 7.4V Rechargeable Li - Ion Battery operating time *** 15 h 15 h Dimensions (HxWxD) 765x290 x93mm 30.12 x11.42x3.66 inches 2.7Kg Weight with batteries	Power		
131.072 (131) kHz 32.768 (33) kHz 32.768 (33) kHz 32.768 (33) kHz 32.768 (33) kHz 512 Hz 640 Hz 512 Hz 640 Hz 512 Hz 640 Hz	Radio	15kHz to 60kHz	15kHz to 60kHz
32.768 (33) kHz	Auto	Power, Radio, 33kHz	Power, Radio, 33kHz
Line 4 inches to 16.4 feet Sonde 0.1 to 10m Sonde 4 inches to 23 feet Sonde 0.1 to 10m Sonde 4 inches to 23 feet Sonde 0.1 to 10m Sonde 4 inches to 32.8 feet Sonde 0.1 to 10m Sonde 10m S	Transmitter Modes	32.768 (33) kHz	32.768 (33) kHz 8.192 (8) kHz 512 Hz
Bluetooth Class 2 BLE dual mode module Bluetooth Classic 2.1 Bluetooth A.0 (LE) Chipset (1): u-blox@GPS Receiver Type: GPS L1C/A, SBAS L1C/A, QZSS L1C/A, GLONASS L1OF, BeiDou B1 Accuracy (2): Horizontal Position 2.5 m Autonomous, 2.0 m SBAS,CEP Start time: Cold 45 s typical, Aided 7 s typical, Hot 1 s typical Memory Capacity Environmental Standard IP66 Operating Temperature -20 °C to +50 °C -4 °F to +122 °F Battery 7.4V Rechargeable Li – Ion Battery operating time*** 15 h Class 2 BLE dual mode module Bluetooth Classic 2.1 Bluetooth A.0 (LE) Chipset (1): u-blox®GPS Receiver Type: GPS L1C/A, GLONASS L1C/A, QZSS L1C/A, GLONASS L1OF, BeiDou B1 Accuracy (2): Horizontal Position 2.5 m Autonomous, 2.0 m SBAS,CEP Start time: Cold 45 s typical, Aided 7 s typical, Hot 1 s typical Accuracy (2): Horizontal Position 2.5 m Autonomous, 2.0 m SBAS,CEP Start time: Cold 45 s typical, Aided 7 s typical, Hot 1 s typical P66 Operating Temperature -20 °C to +50 °C -4 °F to +122 °F -4 °F to +122 °F Battery 7.4V Rechargeable Li – Ion 7.4V Rechargeable Li – Ion Battery operating time*** 15 h 15 h Dimensions (HxWxD) 765x290 x93mm 30.12 x11.42x3.66 inches Weight with batteries 2.7Kg 2.7Kg	Depth Range	Line 4 inches to 16.4 feet Sonde 0.1m to 7m	4 inches to 23 feet Sonde 0.1 to 10m
Bluetooth Classic 2.1 Bluetooth 4.0 (LE) GPS** Chipset (1): u-blox®GPS Receiver Type: GPS L1C/A, SBAS L1C/A, QZSS L1C/A, GLONASS L1OF, BeiDou B1 Accuracy (2): Horizontal Position 2.5 m Autonomous, 2.0 m SBAS,CEP Start time: Cold 45 s typical, Aided 7 s typical, Hot 1 s typical Memory Capacity 8 GB internal memory 8 GB internal memory 8 GB internal memory Environmental Standard IP66 Operating Temperature 7.4V Rechargeable Li – Ion Battery operating time *** 15 h Dimensions (HxWxD) Bluetooth Classic 2.1 Bluetooth 4.0 (LE) Chipset (1): u-blox®GPS Receiver Type: GPS L1C/A, GLONASS L1	Depth Accuracy*	5%	5%
Receiver Type: GPS L1C/A, SBAS L1C/A, QZSS L1C/A, GLONASS L1OF, BeiDou B1 Accuracy (2): Horizontal Position 2.5 m Autonomous, 2.0 m SBAS, CEP Start time: Cold 45 s typical, Aided 7 s typical, Hot 1 s typical, H	Bluetooth	Bluetooth Classic 2.1	Bluetooth Classic 2.1
Environmental Standard IP66 Operating Temperature -20 °C to +50 °C -4 °F to +122°F Battery 7.4V Rechargeable Li – Ion 7.4V Rechargeable Li – Ion Battery operating time **** 15 h 15 h Dimensions (HxWxD) 765x290 x93mm 30.12 x11.42x3.66 inches 30.12 x11.42x3.66 inches Weight with batteries 2.7Kg	GPS**	Receiver Type: GPS L1C/A, SBAS L1C/A, QZSS L1C/A, GLONASS L1OF, BeiDou B1 Accuracy (2): Horizontal Position 2.5 m Autonomous, 2.0 m SBAS,CEP Start time: Cold 45 s typical, Aided 7 s	Receiver Type: GPS L1C/A, SBAS L1C/A, QZSS L1C/A, GLONASS L1OF, BeiDou B1 Accuracy (2): Horizontal Position 2.5 m Autonomous, 2.0 m SBAS,CEP Start time: Cold 45 s typical, Aided 7 s
Operating Temperature -20 °C to +50 °C -4 °F to +122°F -20 °C to +50 °C -4 °F to +122°F Battery 7.4V Rechargeable Li – Ion 7.4V Rechargeable Li – Ion Battery operating time*** 15 h 15 h Dimensions (HxWxD) 765x290 x93mm 30.12 x11.42x3.66 inches 765x290 x93mm 30.12 x11.42x3.66 inches Weight with batteries 2.7Kg 2.7Kg	Memory Capacity	8 GB internal memory	8 GB internal memory
-4 °F to +122°F Battery 7.4V Rechargeable Li – Ion 7.4V Rechargeable Li – Ion Battery operating time *** 15 h 15 h Dimensions (HxWxD) 765x290 x93mm 765x290 x93mm 30.12 x11.42x3.66 inches 30.12 x11.42x3.66 inches Weight with batteries 2.7Kg 2.7Kg	Environmental Standard	IP66	IP66
Battery operating time *** 15 h 15 h Dimensions (HxWxD) 765x290 x93mm 765x290 x93mm 30.12 x11.42x3.66 inches 30.12 x11.42x3.66 inches Weight with batteries 2.7Kg 2.7Kg	Operating Temperature		
Dimensions (HxWxD) 765x290 x93mm 765x290 x93mm 30.12 x11.42x3.66 inches 30.12 x11.42x3.66 inches Weight with batteries 2.7Kg 2.7Kg	Battery	7.4V Rechargeable Li – Ion	7.4V Rechargeable Li – Ion
30.12 x11.42x3.66 inches 30.12 x11.42x3.66 inches Weight with batteries 2.7Kg 2.7Kg	Battery operating time ***	15 h	15 h
	Dimensions (HxWxD)		
	Weight with batteries		

^{*}Depth to an undistorted signal

^{**(1)} All data/information according to manufacturer u-blox@GPS; Leica Geosystems does not assume any liability whatsoever for such information

⁽²⁾ Accuracy is dependent upon various factors including atmospheric conditions, multipath, obstructions, signal geometry and number of tracked satellites.

^{***} Constant use at 20°C/68°F

DA Signal Transmitters

Technical Specifications





MODE	DA220	DA230
Induction Mode Frequencies	32.768 (33) kHz / 8.192 (8) kHz	32.768 (33) kHz / 8.192 (8) kHz
Power Output	Up to 1 Watt max.	Up to 1 Watt max.
Direct Connection Mode Frequencies	131.072 (131) kHz / 32.768 (33) kHz / 8.192 (8) kHz	131.072 (131) kHz / 32.768 (33) kHz / 8.192 (8) kHz / 512 Hz / 640 Hz
Power Output* 1 Watt Model 3 Watt Model	Up to 1 Watt max. Up to 3 Watt max.	Up to 1 Watt max. Up to 3 Watt max.
Environmental Standard	IP67	IP67
Operating Temperature	-20 °C to +50 °C / -4 °F to +122°F	-20 °C to +50 °C / -4 °F to +122°F
Storage temperature	-40°C to +70°C, / -40°F to +158°F	-40°C to +70°C, / -40°F to +158°F
Battery	7.4V Rechargable Li–ion	7.4V Rechargable Li-ion
Battery operating time **	15 h	15 h
Dimensions (HxWxD)	250 x 206 x 113 mm / 9.84 x 8.11 x / 4.45 inches	250 x 206 x 113 mm / 9.84 x 8.11 x / 4.45 inches
Weight with batteries	2.38Kg / 5.25 lbs	2.38Kg / 5.25 lbs

^{*} Utility impedance of 300 Ohms

^{**}Defined at 20°C (77°F) power level 2



Used with the DD Locators and DA Signal Transmitter to trace the route of non metallic drains, ducts or pipes. Trace Rod 50M / Trace Rod 80M



TRANSMITTER CLAMPS

Used with the DA Signal transmitter to apply a trace signal to utilities such as telecom cables, power cables and pipes. Transmitter Clamp 100mm (4") / Transmitter Clamp 80mm (3.15")



PROPERTY PLUG CONNECTOR

Used with the DA Signal transmitter to apply a trace signal to residential electrical supplies



Used to trace the route of drains, sewers plastic pipes and ducts. Available in many sizes to cover a wide range of applications.



Mini Sonde 33

18mm (0.7") diameter with a 33kHz output. Working range 7 metres (23ft)



Duct Sonde 33

24mm (0.95") diameter with a 33kHz output. Working Range 5m (16.4ft)



Midi Sonde 8/33

38mm (1.5") diameter with an 8kHz or 33kHz output. Working Range 5m (16.4ft)



Clamp Sonde 33

40mm (1.57") diameter with a 33kHz output. Clamp sonde clamps onto a 12mm (0.74inch) flexible rod. Working range 5m (16.4ft)



Maxi Sonde 8/33

55mm (2.17") diameter with an 8kHz or 33kHz output. Working range 12m (39.4ft)

Leica Geosystems - when it has to be right

Revolutionising the world of measurement and survey for nearly 200 years, Leica Geosystems is the industry leader in measurement and information technologies. We create complete solutions for professionals across the planet. Known for innovative product and solution development, professionals in a diverse mix of industries, such as surveying and engineering, building and heavy construction, safety and security, and power and plant trust Leica Geosystems for all their geospatial needs. With precise and accurate instruments, sophisticated software, and trusted services, Leica Geosystems delivers value every day to those shaping the future of our world.

Leica Geosystems is part of Hexagon (Nasdaq Stockholm: HEXA B; hexagon.com), a leading global provider of information technology solutions that drive productivity and quality across geospatial and industrial landscapes.



Copyright Leica Geosystems AG, 9435 Heerbrugg, Switzerland. All rights reserved. Printed in Switzerland – 2018. Leica Geosystems AG is part of Hexagon AB. 874472en – 05.18

